

Waianae/Nanakuli Comunity Meeting December 18, 2017 Waianae HS Cafeteria



Chairman's Update

2017 DHHL Legislation Update



- (HB451) Lower Blood Quantum to 1/32 for Successors
- Signed by Governor Ige on the Molokai, July 5, 2017
- Still needs
 Congressional
 Approval

DHHL INITIATIVES

- Subsistence Agricultural Program
- Accessory Dwelling Units
- Vacant Lot Awards
- Rent With Option To Purchase



Land Development Division Update

Freitas Dairy Lots, Waianae

Freitas Dairy Agricultural Lots


Kaupuni Neighborh ood Park

Former Voice of America Property, Mā'ili



- Ulu Ke Kukui
- Hoʻomalu O Nā Kamaliʻi
- Kamehameha Schools Community Learning Center
- USCG Clean-up
- DHHL Residential Community
 - approximately 40 acres
 - approximately 253 units
 - single-family residences
 - duplex residences
 - Legislative Appropriations \$800,000

Nanakuli Drainage Clearing



Waianae Coast Emergency Access Road





Planning Office Update

Planning Office Update

Beneficiaries
 Lands
 Plans

Native Hawaiian Beneficiaries

Applications 44,669 Statewide 32% O'ahu Applications

<u>Lessees</u>

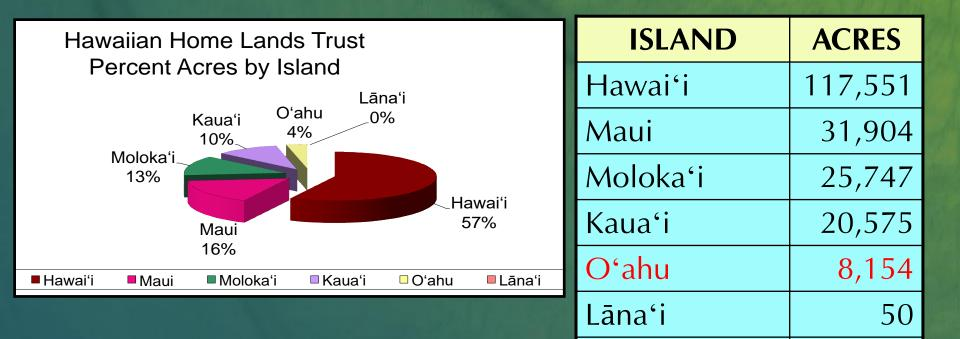
9,882 Statewide 44% Oʻahu Lessees

WAIT LIST	APPLICATIONS
Residential	10,638
Agricultural	3,682
Pastoral	n/a
TOTAL O'AHU:	14,320

AREA	LESSEES
Nānākuli	1,050
Wai'anae	431
Lualualei	180
Princess Kahanu Estates	271
TOTAL WEST: (45%)	1,932

Our Lands...

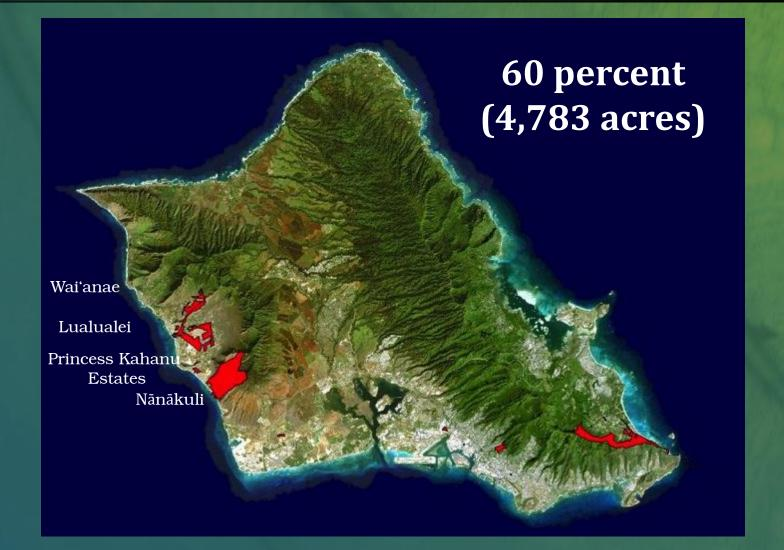
DHHL Statewide Inventory




TOTAL


203,981

DHHL Land in West O'ahu



Island & Regional Plans









Homestead Community Update

Waianae/Nanakuli Homestead Organizations

- Ahupua'a o Nanakuli
- Kaupuni Village Community Association
- Princess Kahanu Estates Association
- Kaupuni Village Community Association
- Nanakuli Hawaiian Homestead Community
 Association
- Waianae Kai Hawaiian Homestead Association
- Waianae Valley Homestead Community Association, Inc.



Open House